## **Strategic Planning Committee**

A meeting of the Strategic Planning Committee will be held at the Forum, Moat Lane, Towcester, NN12 6AD on Monday 11 July 2022 at 2.00 pm

## **Agenda**

1.	Apologies for Absence and Appointment of Substitute Members		
2.	Declarations of Interest		
	Members are asked to declare any interest and the nature of that interest which they may have in any of the items under consideration at this meeting.		
3.	Minutes (Pages 5 - 10)		
	To confirm the Minutes of the meeting of the Committee held on 9 May 2022.		
4.	Chair's Announcements		
	To receive communications from the Chair.		
Pla	nning Applications		
5.	WNS/2022/0292/MAR Phase 1 and PART Phase 1B Norwood Farm, Land East of Sandy Lane Harpole (Pages 13 - 38)		
6.	C/2019/0750/1 Land at Malabar Farm, Staverton Road, Daventry (Pages 39 - 52)		
7.	Urgent Business		
	The Chairman to advise whether they have agreed to any items of urgent business being admitted to the agenda.		
8.	Exclusion of Press and Public		
	In respect of the following items the Chair may move the resolution set out below, on		
	Page 1		

the grounds that if the public were present it would be likely that exempt information (information regarded as private for the purposes of the Local Government Act 1972) would be disclosed to them: The Committee is requested to resolve: "That under Section 100A of the Local Government Act 1972, the public be excluded from the meeting for the following item(s) of business on the grounds that if the public were present it would be likely that exempt information under Part 1 of Schedule 12A to the Act of the descriptions against each item would be disclosed to them"

None Identified.

Catherine Whitehead Proper Officer 1 July 2022

## **Strategic Planning Committee Members:**

Councillor Phil Bignell (Chair) Councillor Ann Addison (Vice-Chair)

Councillor Jonathan Harris Councillor Rosie Herring
Councillor Stephen Hibbert Councillor James Hill

Councillor David James Councillor Charles Manners

Councillor Ken Pritchard Councillor Bob Purser

Councillor Jake Roberts Councillor Cathrine Russell

Councillor John Shephard

## Information about this Agenda

## **Apologies for Absence**

Apologies for absence and the appointment of substitute Members should be notified to <a href="mailto:democraticservices@westnorthants.gov.uk">democraticservices@westnorthants.gov.uk</a> prior to the start of the meeting.

#### **Declarations of Interest**

Members are asked to declare interests at item 2 on the agenda or if arriving after the start of the meeting, at the start of the relevant agenda item

## Local Government and Finance Act 1992 – Budget Setting, Contracts & Supplementary Estimates

Members are reminded that any member who is two months in arrears with Council Tax must declare that fact and may speak but not vote on any decision which involves budget setting, extending or agreeing contracts or incurring expenditure not provided for in the agreed budget for a given year and could affect calculations on the level of Council Tax.

#### **Evacuation Procedure**

If a continuous fire alarm sounds you must evacuate the building via the nearest available fire exit. Members and visitors should proceed to the assembly area as directed by Democratic Services staff and await further instructions.

## **Access to Meetings**

If you have any special requirements (such as a large print version of these papers or special access facilities) please contact the officer named below, giving as much notice as possible before the meeting.

### **Mobile Phones**

Please ensure that any device is switched to silent operation or switched off.

## **Queries Regarding this Agenda**

If you have any queries about this agenda please contact Diana Davies, Democratic Services via the following:

Tel: 01327 322195

Email: democraticservices@westnorthants.gov.uk

Or by writing to:

West Northamptonshire Council
One Angel Square
Angel Street
Northampton
NN1 1ED





## **Strategic Planning Committee**

Minutes of a meeting of the Strategic Planning Committee held at The Forum, Towcester on Monday 9 May 2022 at 2.00 pm.

Present Councillor Phil Bignell (Chair)

Councillor David James (Vice-Chair)

Councillor Penelope Flavell

Councillor Andre Gonzalez De Savage

Councillor Jonathan Harris Councillor Rosie Herring Councillor Charles Manners Councillor John Shephard

Substitute

Councillor Ken Pritchard

Members:

Apologies Councillor James Hill

for

Councillor Stephen Hibbert

Absence:

Officers Surinder Atkar, Planning Solicitor

Diana Davies, Democratic Services Officer Samuel Dix, Principal Planning Officer Jeverly Findlay, Committee Officer

Rebecca Grant, Major Projects Officer, Planning Department Daventry

Rae King, Senior Environmental Health Officer Andrew Longbottom, Principal Planning Officer Chuong Phillips, Principal Planning Officer

Nicky Scaife, Development Management Team Leader

Paul Seckington, Interim Head of Development Management,

**Enforcement and Land Charges** 

#### 53. **Declarations of Interest**

None advised.

#### 54. Minutes

That the Minutes of the Strategic Planning Committee of 11 April 2022 be approved and signed as a correct record.

55. WND/2021/0172 - Reserved Matter, Zone 10 Overstone Leys, Overstone Lane,

WND/2021/0172 for the Reserved Matters application relating to (access, appearance, landscaping, layout and scale) for 350 dwellings (Zone 10) pursuant to outline approval DA/2013/0850 and approval of Condition 26 (noise) and Condition 37 (travel plan).

The Major Projects Officer outlined the information in the addendum report to Committee for the reserved matters application.

Councillor Andre Gonzalez De Savage entered the meeting.

Members' were advised that the Council's Environmental Health Officer had raised significant concerns in relation to noise (internal and external) from the commercial buildings to the south of the site.

Katherine Else, the agent addressed the Committee in support of the application.

Further to enquiries from Members, the Major Projects Officer advised that the principal of residential development had been approved at the outline stage. However Condition 26 required the scheme to meet specific requirements regarding noise levels. Following extensive negotiations the updated submissions from the developer remained unacceptable to the Council and it was now before committee with a recommendation for refusal (as set out in the addendum to the agenda).

Suggestions for mitigating the noise impact from the commercial units included: The provision of double glazing, moving houses further away, changing the style of housing, noise bunds and a suggestion that the developer contact the owner of the commercial unit.

In response to a Member enquiry, the Senior Environment Health Officer reported that bunds had been considered to reduce the impact of noise on the site.

The Chair reminded Members that if they had not been present for the full presentation they would not be in a position to vote.

Councillor David James proposed the application be refused, this was seconded by Councillor Charles Manners and on being put to the meeting was declared carried with six voting in favour, none against. Councillor Andre Gonzalez de Savage refrained from voting.

## **RESOLVED:**

That planning permission be refused for the following reasons:

The proposal is contrary to Policy BN9 of the West Northamptonshire Joint Core Strategy which requires new developments which are likely to result in exposure to sources of pollution to demonstrate they provide opportunities to minimise and where possible reduce pollution issues that are a barrier to achieving sustainable development and healthy communities. In this case the proposed design of the residential scheme would result in unacceptable internal and external noise levels within the development, as a result of noise from the nearby industrial estate.

## 56. DA/2018/0526 Land at Mickle Well Park, Ashby Road, Daventry

DA/2018/0526 for the Reserved matters application (appearance, landscaping, layout and scale) for development of 344 dwellings (including 17 self-build plots) pursuant to condition 1 of outline planning permission DA/2014/0869 in addition to discharge of conditions, 10, 15, 21, 22, 26 & 32

The Principal Planning Officer outlined the information in the report to Committee for the reserved matter application

In response to Members' enquiries, the Principal Planning Officer advised that:

- They would be working with the developer regarding the clustering.
- The policy requirement for the provision of affordable housing for a development was a minimum of 25% and the provision on this development would be higher than that.
- The affordable housing would be 'Tenure Blind' and therefore would not be identifiable.
- The pricing of affordable housing was not within planning control.
- Design guides would set out the specification for the self-build and would include a minimum Sustainable Home Code level 4 and address climate change requirements.
- The Councils requirement to amend the house types and the number of affordable units required to ensure the provision met the policy requirements, would be addressed with the applicant. Should the requirements not be met the application would be re-presented to committee.

George Smith, the agent addressed the Committee in support of the application.

In response to enquiries, the Principal Planning Officer reported that:

- Self-build would be delivered through the design code, where the level of specification would be brought forward.
- Once self-build developers had been identified they would determine the requirements and the specification. The design and build of houses would be set out in a design code.
- The build within the site would be delivered through a selection of projects once the demand had been assessed – not been actively marketed to make the assessment.
- 17 units and additional 7 on phase 1. Legal agreement would need to be varied if the 17 (application approved subject to legal agreement and conditions).
- Local authority would be assisting with the self-build.
- Solar panels would be included within the site.
- There would be provision of Electrical Charging Units for electric vehicles.
- The external appearance of the self-build would be approved through the reserved matters application. The design code specifications would allow for innovation but would be sensitive to the area.
- The provision of two bed houses had been reviewed with the Council's planning strategy team.

- Shared ownership properties were included within the site as per the policy a mix of 2/3 rented 1/3 shared ownership.
- Approval would be subject to the conditions listed and would be capped off before development.
- The community facilities would comprise of a shop and community facility for local groups. Flat would be built on the upper floor above the shop so the area was in constant use to deter antisocial behaviour. The community use D1, D2 had been secured by legal conditions.

Councillor David James proposed the application be approved, this was seconded by Councillor John Shepherd and on being put to the meeting was declared carried unanimously.

#### **RESOLVED:**

That the Assistant Director for Growth, Climate and Regeneration be granted Delegated Powers to finalise matters as set out within the report and then to grant planning permission subject to conditions as deemed appropriate relating to:

- Final plans
- Materials submission
- Securing parking for private motor vehicles
- Implement ecological and landscape management plan
- Secure self-build principles

## 57. N/2014/1429 Dallington Grange, Mill lane, Kingsthorpe, Northampton, NN5 7PZ

N/2014/1429 Application for the partial approval of details submitted pursuant to condition 8 (Design Code) to include all details relating to residential and landscaping areas but excluding details relating to all Commercial Areas, Mixed Use Areas, Grange Farm Commercial Hub, Secondary School and Primary Schools. relating to planning permission N/2014/1429 [Outline Planning Application (all matters reserved except access) for a Sustainable Urban Extension comprising up to 3,000 dwellings including affordable housing; up to 7.2ha employment land (Class B1 office/light industry and Class B2 general industry); a local centre to accommodate a food store (2,230m2), 6 shop units (750m2) for retail (Class A1), professional and financial services (Class A2), restaurant/cafe (Class A3), drinking establishment (Class A4) and hot food takeaway (Class A5); public house/restaurant; nursery (Class D1); 2 primary schools; secondary school; redevelopment of Grange Farm for cafe/restaurant/public house or hotel; extension of the North West Bypass on the site; provision of open space and strategic landscaping and wildlife corridors; surface water/flood management works and associated engineering works for drainage and services.

The Principal Planning Officer outlined the information in the report to Committee for the reserved matter application.

Further to enquiries from Members, the Principal Planning Officer reported:

- The significant build would evolve against the wider development with any necessary changes being made if the build regulations were altered.
- The design and features policy??had not required the developers to include solar panels but would not preclude the developer including them.
- Application of the design code would be enforced through the reserved matters applications and the Sustainable Urban Extension's enforcement officers.
- Consideration had been given to the environment and nature. The design code would provide landscaping, swales and parks within the development which would enhance the biodiversity of the site. Currently it was arable land which was considered poor for biodiversity.
- The design code would be in two parts, residential & landscaping and commercial. The commercial aspects of the development would be addressed at the latter stages of the development.
- The Environmental Health Officer advised that the Section 106 agreement had set out the discharge at 1000 houses.

Nicky Scaife, Senior Planning Officer reported that the risk of noise and pollution from lodge farm industrial estate in the north of the site would be addressed in the conditions on the outline consent.

Councillor Ken Pritchard proposed the application be approved, this was seconded by Councillor David James and on being put to the meeting was declared carried unanimously.

#### **RESOLVED:**

To Delegate to the Head of Development Management and Enforcement to partially approve the details submitted pursuant to Condition 8 (Design Code) to include all details relating to residential and landscaping areas but excluding details relating to all commercial areas, mixed use areas, Grange Farm commercial hub, secondary school and primary schools subject to the following matters being addressed in a revised design code and considered acceptable:

- The submission of a revised section of the code on car parking
- The submission of a revised section of the code on the SUDS
- The submission of a revised section of the code on the house typologies
- The submission of a revised section of the code on waste
- The submission of a revised section of the code on landscaping

## 58. WNS/2021/1939/MAF Land adjoining Cherwell Valley Business Park OX17 3AA

WNS/2021/1939/MAF solar park with associated infrastructure including two substations, raised plinths and reinforced grass track.

The Principal Planning Officer outlined the information in the report to Committee for the application for the solar park. And updated the Committee with regard to objections received and the conditions to recommendations which had been added.

#### Strategic Planning Committee - 9 May 2022

Further to enquiries from Members, the Principal Planning Officer advised:

- An informative could be added to this application to ensure it reverted to arable land and did not become a brown field site.
- The land could be utilised for grazing.

Nicholas Wyke, representing Peter Frampton, the agent, addressed the Committee in support of the application.

Further to enquiries from Members, the agent advised:

- The contractor would be responsible for maintaining the solar panels.
- A construction management plan would be drawn up, and a public consultation undertaken which would include affected neighbouring parishes.
- An agreement had been made with western power who would take the renewable power.
- The agent was not aware of a plan to increase this site to connected plots of land.

Further to enquiries from Members, the Principal Planning Officer reported:

- Solarsense had produced the service reports and technical specifications.
- The requirement for signage to provide a point of contact for maintenance issues, could be included in the conditions.
- The specification for an unobtrusive colour of fencing could be specified in the conditions.

Councillor John Shepherd proposed the application be approved, this was seconded by Councillor Andre Gonzalez de Savage and on being put to the meeting was declared carried unanimously.

#### **RESOLVED:**

To delegate to the Head of Development Management and Enforcement to Grant Permission subject to the conditions set out in the reports submitted (and any amendments to the conditions as deemed necessary).

#### 59. Urgent Business

There were no items of Urgent Business.

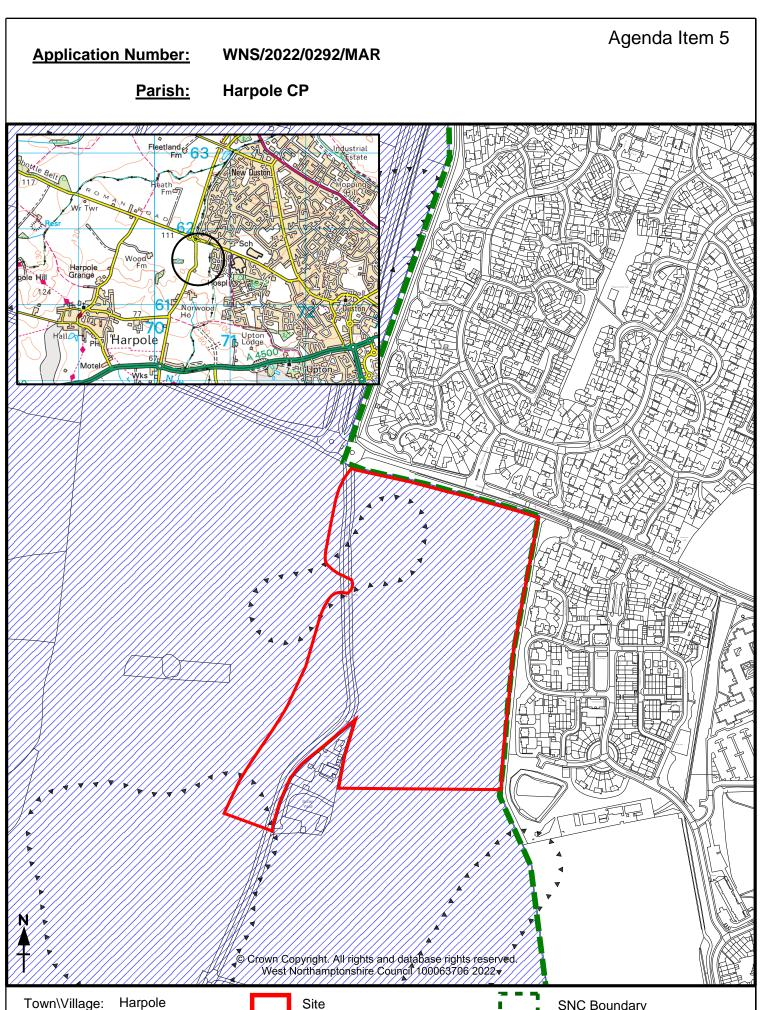
The meeting closed at 4.05 p	om
Chair: _	
Date:	

# West Northamptonshire Council Strategic Planning Committee Monday 11 July 2022

Agenda Item	Ward	Application Number	Location	Recommendation	Officer
5	Bugbrooke	WNS/2022/0292/MAR	Phase 1 and PART Phase 1B Norwood Farm, Land East of Sandy Lane Harpole	*Grant Permission	Suzanne Taylor
6	Daventry West	C/2019/0750/1	Land at Malabar Farm, Staverton Road, Daventry	*Agree to Discharge the Design Code Condition	Rebecca Grant

<sup>\*</sup>Subject to conditions





Harpole Town\Village:

Site of Archaeological Asset

**SNC** Boundary

Grid Location: SP7061161600

11.3960 Ha

Special Landscape Area

Page 13

Map Scale: 1:5000

Site Area:



Application Number: WNS/2022/0292/MAR

**Location:** Phase 1 and PART Phase 1B Norwood Farm, Land East Of

Sandy Lane Harpole

**Proposal:** Reserved Matters (appearance, landscaping, layout and scale)

relating to Phase 1 and PART Phase 1B (as shown on Indicative Phasing Plan 24556 RG-M-80 Rev G dated 20.10.20) for the provision of 349 dwellings, in accordance with planning permission ref S/2016/1324/EIA (The outline application was

accompanied by an Environmental Statement)

Applicant: Miller Homes Ltd

Agent:

Case Officer: Suzanne Taylor

Ward: Bugbrooke

Reason for Referral: Affects Sustainable Urban Extension

**Committee Date:** 11/07/2022

#### **EXECUTIVE SUMMARY OF PROPOSALS AND RECOMMENDATION**

RECOMMENDATION: DELEGATE TO THE ASSISTANT DIRECTOR FOR GROWTH, CLIMATE AND REGENERATION TO GRANT PERMISSION SUBJECT TO CONDITIONS AND RECEIPT OF SATISFACTORY AMENDMENTS

#### **Proposal**

Reserved matter application for a residential phase of Norwood Farm SUE comprising 349 dwellings (to include 15% affordable houses), public open space, surface water attenuation pond and Local Equipped Area of Play (LEAP).

#### **Consultations**

The following consultees have raised **objections** to the application:

Upton Parish Council

The following consultees have raised **no objections** to the application:

• Harpole Parish Council, External Funding Partnership, Archaeology, Sport England, Strategic Housing, Planning Policy, Environmental Protection, Building Control,

The following consultees have made comments on the application:

 Ward Member, Duston Parish Council, Local Highway Authority, CPDA, Stagecoach, NHS, Ecology, Recreation and Leisure.

5 letters of objection have been received.

#### Conclusion

The application has been assessed against the relevant policies in the NPPF, the adopted Local Plan and other relevant guidance as listed in detail at Section 8 of the report.

The key issues arising from the application details are:

- Principle of Development
- Design and Layout
- Density and Mix of House Types
- Affordable Housing
- Highways and Parking
- Open Space and LEAP
- Surface Water and Foul Drainage
- Residential Amenity

The report looks into the key planning issues in detail, and Officers conclude that the proposal can be made acceptable with the submission of amended plans and subject to conditions.

Members are advised that the above is a summary of the proposals and key issues contained in the main report below which provides full details of all consultation responses, planning policies, the Officer's assessment and recommendations, and Members are advised that this summary should be read in conjunction with the detailed report.

#### **MAIN REPORT**

#### 1. APPLICATION SITE AND LOCALITY

- 1.1 The application site covers just under 11.5 hectares and represents Phase 1 and part of Phase 1B of the 104.77 hectare Norwood Farm SUE allocation (Policy N9A of the LPP1). The site also encompasses a small part of the southeasternmost section of the Northampton West SUE allocation (Policy N4 of the LPP1). The areas of the site to the east of the existing Sandy Lane lie within the Harpole Neighbourhood Plan area.
- 1.2 The site is predominantly agricultural land located on the western edge of Northampton's urban area with Sandy Lane running north/south along the western boundary. To the east lies an existing hedge/landscape buffer to existing residential properties within the St Crispin's development.
- 1.3 The majority of the site gently slopes down from north to south and east to west with a couple of steeper sloping sections to the south and west. The roundabout junction of Berrywood Road with Sandy Lane sits adjacent to the north western corner of the site. Native species trees and hedgerows characterise the boundaries of the parcel. To the south west lies the village of Harpole and to the north is the residential area of New Duston. The site also shares boundaries with two existing businesses (Sandy Lane Nurseries and T S Threadgold) which are situated off the existing Sandy Lane.
- 1.4 The boundary between the former Northampton and South Northamptonshire administrative areas runs broadly north south along the eastern site boundary. This site lies wholly within the former administrative boundary of South Northamptonshire (known as Norwood Farm). The site lies within the Hemplow Hills, Cottesbrooke and Brington Special Landscape Area.

#### 2. CONSTRAINTS

- 2.1. The application site is within:
  - N9a and N4 SUE allocations in LPP1;
  - 2KM of various Local Wildlife Sites (Nobottle Belt, Oldfield Thicket, Harlestone Firs, Bottom Spinney, Camp Lane & Drain, Heath Spinney & Brook, Berry Wood, Dallington Brook Grassland, Upton Pasture)
  - High, Medium and Low Surface Water flooding areas;
  - Harpole Neighbourhood Plan Area;
  - Hemplow Hills, Cottesbrooke and Brington Special Landscape Area;
- 2.2. The following constraints lie within the site:
  - Various archaeological assets across the site (Probable Romano-British Settlement, Monument ID: MNN6119; Possible Prehistoric & Romano British Activity, Monument ID: MNN1929);

#### 3. DESCRIPTION OF PROPOSED DEVELOPMENT

- 3.1. A hybrid planning permission was granted in 2020 for Norwood Farm SUE. This granted full planning permission for the missing section of the Sandy Lane Relief Road within the site and outline permission for up to 1,900 dwellings (with associated infrastructure including local centre, primary school, public open space/Country Park).
- 3.2. This development is a reserved matters application seeking detailed planning permission for some of the earlier residential phases of the SUE. The details include 349 dwellings (of which 14.9% are affordable) with associated open space, children's Local Equipped Area of Play (LEAP) and other related infrastructure.
- 3.3. *Timescales for Delivery*: The applicant has advised that, in the event that planning permission is granted, they anticipate development commencing in August 2022 with the first houses being occupied by May 2023.

#### 4. RELEVANT PLANNING HISTORY

4.1. The following planning history is considered relevant to the current proposal:

Application Ref.	Proposal	Decision
WNS/2021/0894/MAR	Reserved Matters submission relating to phase 1a pursuant to hybrid planning permission S/2016/1324/EIA. RM for phase 1a comprising 439 new homes with associated infrastructure, open space and children's Local Equipped Area of Play, with 15% affordable housing	APPROVED
WNS/2021/1198/MAR	Reserved matters (scale, layout, appearance and landscaping) for the provision of sports pitches, pavilion, country park, play areas and public open space, in accordance with planning permission ref S/2016/1324/EIA.	APPROVED

S/2016/1324/EIA	Hybrid planning application seeking both	APPROVED
	full and outline planning permission for:	
	Part A: Outline planning permission for a	
	sustainable urban extension comprising:	
	Up to 1,900 dwellings (use class C3);	
	Public open space and children's play	
	areas; Landscape areas, new landscape	
	planting and hydrological attenuation	
	features and sustainable drainage	
	systems; Primary school (use class D1);	
	and Mixed use local centre which may	
	include residential (use class C3), retail	
	(use classes A1, A2, A3, A4 and A5), and	
	health and community facilities (use class	
	D1).	
	Part B: Full planning permission for:	
	Demolition of any on site buildings or	
	structures; and Routing of Sandy Lane	
	Relief Road and associated vehicular	
	access points.	
	Application is accompanied by an	
	Environmental Impact Assessment.	

#### 5. RELEVANT PLANNING POLICY AND GUIDANCE

## **Statutory Duty**

5.1. Planning law requires that applications for planning permission must be determined in accordance with the development plan unless material considerations indicate otherwise.

#### **Development Plan**

5.2. The Development Plan comprises the West Northamptonshire Joint Core Strategy Local Plan (Part 1) which was formally adopted by the Joint Strategic Planning Committee on 15<sup>th</sup> December 2014 and which provides the strategic planning policy framework for the District to 2029, the adopted South Northamptonshire Local Plan (Part 2) and adopted Neighbourhood Plans. The relevant planning policies of the statutory Development Plan are set out below:

## West Northamptonshire Joint Core Strategy Local Plan (Part 1) (LPP1)

- 5.3. The relevant polices of the LPP1 are:
  - SA Presumption in Favour of Sustainable Development
  - S1 Distribution of Development
  - S3 Scale and Distribution of development
  - S4 Northampton Related Development Area
  - S5 Sustainable Urban Extensions
  - S6 Monitoring and Review
  - S10 Sustainable Development Principles
  - S11 Low Carbon and Renewable Energy

- C1 Changing Behaviour and Modal Shift
- C2 New Developments
- C3 Strategic Connections
- C5 Enhancing Local and Neighbourhood connections
- R1 Spatial Strategy for Rural Areas
- RC2 Community Needs
- H1 Housing Density and Mix and Type of Dwellings
- H2 Affordable Housing
- H4 Sustainable Housing
- BN1 Green Infrastructure Connections
- BN2 Biodiversity
- BN5 The Historic Environment and Landscape
- BN7a Water Supply, Quality and Waste Water
- BN7 Flood Risk
- BN8 The River Nene Strategic River Corridor
- BN9 Planning for Pollution Control
- BN10 Ground Stability
- INF1 Approach to Infrastructure Delivery
- INF2 Contributions to Infrastructure requirements
- N9A Northampton Norwood Farm/Upton Lodge Sustainable Urban Extension

## South Northamptonshire Local Plan (Part 2) (LPP2)

- 5.4. The relevant policies of the LPP2 are:
  - SS1 The Settlement Hierarchy
  - SS2 General development and design principles
  - LH1 Residential development inside and outside settlement confines
  - LH8 Affordable Housing
  - LH10 Housing Mix and Type
  - SDP2 Health facilities and wellbeing
  - INF1 Infrastructure delivery and funding
  - INF2 Community facilities
  - INF4 Electric vehicle charging points
  - GS1 Open space, sport and recreation
  - GS2 Local green spaces
  - HE1 Significance of heritage assets
  - HE2 Scheduled ancient monuments and archaeology
  - HE5 Listed Buildings
  - HE6 Conservation Areas
  - HE7 Non designated heritage assets
  - NE2 Special Landscape Areas
  - NE3 Green infrastructure corridors
  - NE4 Trees, woodlands and hedgerows
  - NE5 Biodiversity and geodiversity
  - NE6 SSSI and protected species

#### Harpole Neighbourhood Plan (NHP)

- 5.5. The relevant policies of the (NHP) are:
  - Policy H2 Integrated tenures;
  - Policy H3 Design Principles;
  - H6 Green Wedges;
  - H9 Green Infrastructure and Biodiversity;
  - H10 Protecting and Enhancing Local Landscape Character in Harpole Parish;
  - Policy H11 Traffic Management and Transport Improvements;
  - H12 Footpaths/cycleways/connectivity.

#### **Material Considerations**

- 5.6. Below is a list of the relevant Material Planning Considerations
  - National Planning Policy Framework (NPPF)
  - Planning Practice Guidance (PPG)
  - Supplementary Planning Guidance
  - Nortoft Study: Planning for the Future of Open Space, Sport and Recreation in West Northamptonshire
  - Strategic Development Framework (SDF) Strategic Development Framework –
    a document produced as a technical guide/evidence base to inform the master
    planning process and as a tool to guide and co-ordinate future development in
    West Northamptonshire. It does not constitute planning policy, but it is consistent
    with and amplifies the LPP1 strategic policy framework of providing a 'plan-led'
    approach to guide development of the SUE's.
  - Northamptonshire Parking Standards

#### 6. RESPONSE TO CONSULTATION

Below is a summary of the consultation responses received at the time of writing this report.

Consultee Name	Comment
Ward Member	Comments
Cllr Golby	Supports the position of Duston Parish Council.
	Strategic road infrastructure (including the SLRR) should have been delivered up front to avoid detrimental highway impacts on the local community.
	Concern that the local infrastructure is being severely stretched for Duston residents with reference to increase in traffic and pressure on Primary Health Care (St Luke's Medical Centre). Questions if public open space/amenities will be adequate to serve the new residents.
	Notes the concerns of local residents about the ecological impacts of the development and seeks assurance that mitigation is provided to safeguard wildlife.

Harpole Parish	No objection
Council	The plans accord with the Norwood Farm masterplan.
Duston Parish	Comments
Council	Improvements need to be made to the local network to mitigate the impact of increased traffic.
	Agree with the LHA that confirmation is sought to ensure that the SLRR dualling corridor can be accommodated by the development.
	Request that S106 monies are spent in Duston to support local amenities such as schools, GP surgeries and library.
Upton Parish Council	Object Significant improvements would need to be made to the local road network as the development in its current form will inevitably have a negative impact on Upton and will significantly increase traffic on local roads. The delivery of the Sandy Lane Relief Road (SLRR) and then also the proposed Northampton North West Bypass is critical to reduce traffic congestion in Upton as highlighted by the local Highway Authority.
	Requests that s106 / CIL to be spent/passed to Upton Parish Council area to improve and enhance local amenities.
Local Highway Authority	Comments
,	Original Submission: Requests that a number of amendments are made to the proposals:
	• If the private drive by plot 348 is proposed to be a shared access, serving two to five dwellings, (up to but not exceeding a maximum length of 45m from the highway boundary), it must have a minimum width of 4.5m for the first 10.0m from the highway boundary to enable two opposing vehicles to pass.
	• The shared access by plot 6 must meet the highway at 90 degrees to ensure vehicles have maximum visibility in both directions when exiting onto the highway. All access must meet the highway at 90 degrees and will require amending site-wide. Eg plots 340 & 32.
	Single garages cannot be counted as parking spaces as these are often used for storage, please amend site-wide in line with Northamptonshire Parking Standards.
	The area serving plots 287 to 235 has too many parking bays and parking courts in such a condensed area.
	• No more than 4 spaces are permitted before full height kerb is provided. This consist of 2 x 900mm tapered kerbs and a 900mm dropped kerb which equates to 2.7m between parking spaces. E.g. by plot

334.

- The use of rear parking courts is not supported as these are often not used resulting in vehicles parking on the highway where they cause an obstruction. (Officer Note: Although the LHA prefer that parking courts are not utilised these have been approved for Norwood Farm SUE as per the Design Code).
- Tandem parking is not permitted in parking courts for example plots 306,308, 309 & 313 please amend site-wide.
- It is not permitted for private drives to be drive through, see plots 282 to 286, please amend detailing a permanent structure suitably placed to stop vehicles.
- The private drive which starts by plot 213 is unacceptable and will require re-designing as there are currently 2 parking courts taking access along with numerous additional dwellings with parking allocations. The LHA only permit 5 dwellings to take access from a private drive.
- Visitor spaces within private drives are for the use of occupants and visitors to those dwellings only.
- Please provide tracking for the parking allocation for plot 151, 105, 112.
- One of the proposed junctions is too acute and close to the junction with the main carriageway.
- Too many dwellings with access off a what appears to be a private drive between plots 24 & 29.
- Dwellings should be set back a minimum of 1m from the highway to ensure doors & windows or RWG do not overhang the highway e.g. Plot 33.
- It is not permitted for a carriageway to change to a shared surface as detailed between plots 30 & 41 except for at junctions, please amend.
- Where is the proposed parking for plots 39-44.
- Please ensure the footpath continues at 2m around all sides of the turning head between plots 83 & 88.
- No more than 100m of straight carriageway will be permitted without a raised table being suitably positioned within the length.
- The applicant is required to demonstrate a suitably wide proposed corridor to facilitate the eventual future dualling of the SLRR.

Confirms that the site is not affected by a PROW.

#### Amended Proposal:

Makes the following comments:

- The Primary Roads should measure 6.5m to meet the LHA Standards as they are currently detailed at 6.3m (Officer Note: Primary Street carriageways have already been agreed at 6.3m for Norwood Farm SUE as per the Design Code in consultation with the LHA)
- How are speeds proposed to be reduced to 20mph on the section of carriageway off the primary road by plot 8.
- The junction to the shared surface arrangement between plots 8 and 21 is too close to the Primary Road.
- All vehicular accesses onto the highway must meet the carriageway at 90 degrees to ensure maximum visibility in both directions is achievable, please amend site-wide. Eg plot 31
- Please ensure the footpath is correctly detailed at 2.0m around all sides of the turning head between plots 32 and 37.
- The shared surface arrangement by plot 123 must be for a maximum of 20 properties; currently there are 15 taking access from the proposed shared surface within this development. The other side of the street falling outside the red-line has not yet been planned; this will require addressing on the revised plan as is currently unacceptable.
- The parking along this shared surface in the bullet point above by plot 23 must be addressed as no more than 4 spaces are permitted before a full height kerb is provided. This consists of 2 x 900mm tapered kerbs and a 900mm dropped kerb which equates to 2.7m between parking spaces.
- Tracking is required for a large family car for the two parking bays allocated to plot 152.
- The side arm of the turning head by plot 167 extends too far, please reduce this arm ensuring there are no more than 5 properties then taking vehicular access from the private drive. This also requires addressing for the extended arm of the turning head by plot 194.
- This whole section of private drive by plot 213 is currently unacceptable & will require redesigning. A maximum of 5 properties are permitted to take vehicular access off a private drive; there are at least 12 dwellings with allocated parking of this private drive.
- The private drive by plot 287 must meet the highway at 90 degrees.
- Please ensure traffic calming is implemented on sections of the

	highway where there is 100m of straight carriageway; this should be in the form of a raised table.
	• Please note that any trees within private areas are required to be 2.5m from the highway boundary; any hedges or shrubs should be set back 1.0m.
	The also comments that the SLRR plan is not acceptable because it shows the potential future dualling land either side of the carriageway instead of on one side. (Officer Note: The proposed design for dualling land either side of the carriageway was approved on the basis of LHA agreement under planning refs: S/2020/2140/COND; WNS/2021/1623/106CD and S/2020/2126/MAR).
Surface Water	No comments received to date
Drainage Team	
(AKA Lead Local	
Flood Authority)	No comments
External Funding Partnership	No comments
Archaeology	No comments
Police Crime	Comments
Prevention	Lockable gates, key operable from
Design Advisor	both sides required at the entrance to all alleyways.
	Combining bin and cycle storage in one unit is not acceptable.  (Officer Note: bin and cycle storage are in separate buildings for
	Gateway Building 1 and the store building for Gateway Building 2
	has separate sections for bikes and bins)
	The hedging shown around the LEAP will require a maintenance
	agreement to ensure it is maintained at or below
	1 metre in height to maintain surveillance.
Sport England	No comments
Stagecoach	Comments
	Recommends that additional pedestrian routes are provided to
	connect residents to bus stops on the SLRR
	(Officer Note: a pedestrian connection to the bus stop on SLRR has been added)
NHS	Comments
Northamptonshire	Request financial contribution towards Primary Care.
CCG	(Officer Note: This has already been agreed under the S106 for
	the hybrid permission)
Northants and	No comments received to date
Beds Wildlife	
Trust	
Strategic Housing	No objection
	Original Submission:
	The affordable housing mix is not acceptable and an alternative
	mix has been recommended for the applicant to consider which better reflects the housing need for the area.
	TI
	The tenure split of the 52 affordable housing units proposed has not been provided. There should be 26 rented units and 26 low-cost home ownership units.

	The accommodation schedule/site layout plan to be provided will also need to show the tenure of each of the affordable housing plots.
	Amended Proposal:
	No objection.
Planning Policy	No objection
Ecology Officer	Comments
	Makes a number of specific recommendations about the removal
	of some non-native plant species from the landscaping proposals
	and replacement with more appropriate alternative species.
Environmental	No objection
Protection	No concerns on the basis that safeguarding conditions have been applied to the outline permission
Building Control	No objection
	All surface water to soakaway, fire vehicle access to be
	ascertained, Radon protection to be ascertained
Recreation and	Comments
Leisure	Makes recommendations for footpaths and soft landscaping and
	advises that the LEAP should meet the Fields in Trust standards
Waste and Recycling	No comments received to date

#### 7. RESPONSE TO PUBLICITY

Below is a summary of the third party and neighbour responses received at the time of writing this report.

- 7.1. There have been 4 responses raising the following objections/comments on the **Original Submission** (relevant planning considerations paraphrased):
  - Concern about new footpath connections between the site and St Crispin's in terms of loss of hedge/wildlife corridor and increase in antisocial behaviour;
  - Concern that the Sandy Lane Relief Road will not be completed before this
    development can be implemented resulting in increased traffic congestion on the
    existing highway infrastructure;
  - Concern about the impact of the development on existing local infrastructure: highways; primary health care; detrimental to wildlife/loss of habitats/hedges;
  - Concern about noise, vibration, dust, nuisance during construction;
  - Plans do not show an acoustic barrier between the development and existing, adjacent business uses/concern about noise nuisance for future occupiers of the development;
  - Security fencing is required for existing, neighbouring business uses;
  - Loss of light;
  - Delivery/HGV/customer access for existing businesses needs to be considered;
  - Loss of passing trade for the existing business and request for signage;
  - Consider that the siting of public open space, local centre and school should be close to the businesses;
  - Request for mature tree planting to be provided along the eastern site boundary to screen the new development from existing houses;

- 7.2. There has been 1 further letter of objection from a neighbour raising the following new objections/comments on the **Amended Proposal** (relevant planning considerations paraphrased):
  - Concern that the proposals would result in the loss of drainage ditches that currently exist on either side of the existing Sandy Lane thereby creating surface water flooding;
  - Concern that the access needs of the businesses have not been taken into account;
  - Concern about loss of hedges;
  - Request for grass verge adjacent to property or redesign of road layout to allow fence;
  - Request for advanced directional signage for the businesses

#### 8. APPRAISAL

#### Principle of Development

- 8.1. This application is a detailed reserved matters proposal and the principle of the development has already been approved under hybrid planning permission S/2016/1324/EIA in June 2020. The site lies on land allocated for development within the LPP1 under Policy N9A (Norwood Farm/Upton Lodge). The approved Norwood Farm Design Code also sets out agreed parameters for the development.
- 8.2. This application can only examine the detailed matters submitted and the principle cannot be reassessed here.

Conclusion

8.3. Hybrid planning permission has recently, already been granted for this development where it was determined that the development was acceptable in principle. This application only seeks approval of details pertaining to this permission and therefore the principle of the development cannot be reassessed at this time.

## Design and Layout

Policy Context

8.4. Policy SS2 of the LPP2 requires new development to use a design led approach to ensure that developments are compatible with their surroundings. In this case a Design Code has been agreed for Norwood Farm which has assessed local character and sets out the general design rules to be applied to detailed schemes for the various Phases within the development. Matters not covered by this Design Code would be considered against the South Northamptonshire Design Guide.

Assessment

8.5. The general layout of the streets and blocks are consistent with the approved Land Use Parameter Plan of the hybrid permission and the Regulating Plan within the Design Code. Phase 1 and part of 1B is divided up into a series of residential blocks and open spaces by Primary Streets, Secondary Streets and Side/Shared Surface Streets. The dwellings are predominantly located around the perimeter of each block with frontages facing outwards thereby creating good surveillance of the public realm/streets and private and secure rear gardens within the centre of the blocks. This aligns with good urban design principles and the Design Code.

- 8.6. Most dwellings are located in a 'back-to-back' arrangement (i.e. rear garden boundary to rear garden boundary) which will help to ensure that rear gardens are more secure, private and tranquil and create active, well overlooked and safer streets and public spaces. Public facing boundary enclosures (including those around parking courts) will be brick walls to create a better quality of development which will enhance the character and appearance of the scheme. At the time of writing this report there were still a number of parking courts with fencing proposed as the means of enclosure but this is anticipated to be resolved by the applicants.
- 8.7. The proposals include approximately 20 different house types with some of these having variations (different architectural detailing and facing materials) in order to respond to the character areas and the type of frontages set out in the approved Design Code. The Design Code divides the development into 3 main Character Areas (CA): Urban Core (UC); Upton Lodge (UL) and Rural Edge (RE). Phase 1 and part of Phase 1B lies entirely within the Urban Core CA.
- 8.8. The Urban Core CA takes its cues from Upton and allows for both contemporary or traditional interpretations with a more urban emphasis. This CA covers the majority of the SUE and for this reason it includes 3 further frontage responses: Sandy Lane Relief Road; Primary Street and Park. This application for Phase 1 and part Phase 1B includes all three types of frontage. To provide some additional distinctiveness the proposals also include an Urban Core Edge to address the eastern edge of the development where it adjoins the existing landscape buffer for residential development at St Crispin's.
- 8.9. **Park Frontage** The proposals include a Park Frontage to Berrywood Road where the Design Code also indicates the use of Key Buildings to act as a landmark and to distinguish the gateway/entrance to Norwood Farm SUE. To address this the frontage utilises two large gateway buildings which would provide 1 and 2 bed flats. Their design takes contemporary references from Upton and more traditional vernacular and by utilising traditional facing materials of natural stone and brick these would harmonise with a number of more traditional style dwellings faced in the same materials which would comprise this frontage. The flats would be provided with shared bin and cycle stores and car parking would be predominantly within semi-private parking courts. This is all consistent with the aspirations of the approved Norwood Farm Design Code.
- 8.10. Sandy Lane Relief Road Frontage This frontage response is characterised by a variety of house types (Flat over Garage (FoG) units, semi-detached and terraced, 2 and 3 bed dwellings of 2 or 3 storeys) all of a contemporary style. Facing materials would be red brick with grey roof tiles and incorporate modern timber cladding and feature brickwork detailing. The majority of houses along this frontage would have on plot parking on driveways to the sides of the dwellings. This is consistent with the parameters set out in the Design Code.
- 8.11. **Urban Core and Urban Core Edge** The majority of the site would be within the Urban Core CA and this applies to the central areas within the development which are mainly accessed via secondary/side streets and therefore less visible/public. The architectural style is predominantly traditional (interspersed with some more simple and contemporary detailed units). The houses along the primary streets within the UC would be discernible through the use of railings to the fronts, a predominance of regularly spaced detached houses with parking to the side (not frontage) and a formal building line. The regular use of rendered plots will also help to make the primary streets distinctive. Secondary streets/shared streets within the UC will feature open fronts, more common use of frontage parking, more semi-detached and terraced houses which would be less regularly spaced and have an informal building line. The majority of plots will be faced in brick.

- 8.12. The UC Edge would be of a traditional and suburban style. It would be discernible from other secondary streets/shared streets within the development by utilising more spaced out, larger, detached houses with open fronts and side parking and a less rigid building line. About 25% of the houses on this frontage would be faced in natural stone. These approaches are consistent with the Design Code.
- 8.13. Whilst the majority of the house types and detailing are in line with the Design Code there are a number of detailed design matters (such as the siting of chimneys and the size/proportions of windows) relating to some plots which need to be addressed by the applicant. These matters are relatively minor and officers are confident these can be resolved.

#### Conclusion

8.14. Assuming that the detailed design of some plots can be revised and boundary enclosures for the parking courts are all amended to screen walls, the proposed layout, house types and density would be consistent with the approved hybrid permission and Design Code parameters. If the recommended amendments are made Officers would be satisfied that Phase 1 and part of Phase 1B would create an attractive living environment for a new community and be sympathetic to the character and appearance of the area.

## Density and Mix of House Types

Policy

8.15. Policy H1 of LPP1 requires housing developments to provide for a mix of house types, sizes and tenures and to cater for the needs of older people and vulnerable groups. It also states that developments within the SUEs should achieve minimum average densities of 35 dwellings per hectare.

#### Assessment

- 8.16. **Density** Taking account of the net developable area (NDA) in accordance with paragraph 9.13 of LPP1 the density of this Phase comes out at approximately 40.8 dph (dwellings per hectare). As this phase is adjacent to existing residential areas in Northampton and will not have a rural edge or need to provide any large infrastructure elements it is considered that this higher density is needed to help achieve the overall aim of 35 dph for Norwood Farm. This is because other phases will have a lower density to take account of their needing to harmonise with adjoining rural areas and open spaces. For example, the recently approved Phase 1A had a density of 33.26 dph (based on the NDA) which resulted from its having to sensitively address neighbouring open countryside and amenity spaces and provide large SUDs attenuation ponds.
- 8.17. The Urban Core CA (which should typically achieve 35-40dph) applies to the entirety of these Phases and provides an opportunity to increase the overall density of dwellings across the SUE. It is therefore considered that the proposed development is consistent with the aims of Policy H1 of the LPP1.
- 8.18. **Mix** The proposals include 1 bed (approx. 1%), 2 bed (approx. 21%), 3 bed (approx. 52%), 4 bed (approx. 24%) and 5 bed (approx. 2%) accommodation. These are provided as single storey, 2 storeys and 2.5 storeys and include small blocks of flats, terraced houses, semi-detached houses, maisonettes and detached houses. The dwellings are primarily 2 storey detached and semi-detached houses but there are also a smaller number of terraces, small blocks of flats and flats over garage units (FOGs).

8.19. It is considered that Phase 1 and part Phase 1B will incorporate a good range of different dwelling options accordance with Development Plan policies.

Conclusion

8.20. The proposed mix of house types and density of development are consistent with the Development Plan, the approved hybrid permission and the Design Code parameters. Officers are satisfied that Phase 1 and part Phase 1B would create an appropriate selection of housing opportunities to meet the needs of the area and make the best use of the land whilst remaining sympathetic to the character and appearance of the area and delivering the necessary infrastructure.

#### Affordable Housing

- 8.21. Being located in the Northampton Related Development Area (NRDA) Policies H2 of the LPP1 and LH8 of the LPP2 require 35% of new dwellings to be affordable. In this case a Viability Appraisal was undertaken during the consideration of the hybrid application and it was found that the development would not be viable if 35% of the new dwellings to be provided were affordable but the scheme could deliver 15% in the first phases (up to 800 dwellings) and then 17.5% in the later phases (from 800 to 1900 dwellings). This is subject to review after 800 dwellings have been provided and if the viability of the scheme has improved a higher percentage of affordable dwellings can be secured. The hybrid is approved on this basis and these terms are set out in the S106 agreement.
- 8.22. The proposals represent the first 788 dwellings of the development (i.e. 349 dwellings plus the 439 dwellings already approved for Phase 1A) and therefore the agreed percentage of affordable dwellings to be provided is 15%. This application includes 52 affordable units (split 50/50 between affordable rent and shared ownership) which complies with the agreement.
- 8.23. Strategic Housing colleagues have no objections to the proposals.

Conclusion

8.24. The development complies with the planning obligation for the outline planning permission and Strategic Housing do not object to the proposed scheme. The development is therefore considered to be acceptable in terms of the affordable housing provision.

#### Highways and Parking

Policy Context

8.25. Policy SS2 of LPP2 requires developments to have a safe and suitable means of access. The adopted Northamptonshire Parking Standards also applies to this development.

Assessment

8.26. The road layout proposals for Phase 1 and part Phase 1B include a hierarchy of streets which follow the approved Regulating Plan and Streets Typology Plan in the Design Code. The main site access (approved under the hybrid) will be from Berrywood Road through the construction of a new roundabout that will also serve Weggs Farm Road. This will connect to new Primary Streets that will run through the middle of this Phase and ultimately link through to the proposed SLRR and to later phases (Phase 2A and Phase 3). The applicants have added a pedestrian link to the south-west of the site to connect the development to the bus stop which will be provided on the new SLRR.

- 8.27. As detailed in Section 6 'Response to Consultation' above the LHA gave detailed advice on a number of changes that needed to be made to the highway layout proposals and at the time of writing this report the applicants were amending their drawings to address these matters.
- 8.28. With regard to parking provision Phase 1 and part Phase 1B would provide an adequate number of spaces for residents using a variety of parking solutions in accordance with the Adopted Northamptonshire Parking Standards SPD and Design Code. Each dwelling would benefit from off-road parking either on a driveway to the side of the building (majority), or to the front OR within a small parking court. The number of parking spaces being provided excludes most garages (which are to be provided for some dwellings) except 1 space can be counted towards the total within a double garage.
- 8.29. In terms of visitor parking 87 spaces are proposed on street for all street types with some dedicated bays off the main carriageway in accordance with Northamptonshire Parking Standards. A number of the visitor spaces are proposed on the carriageway close to the entrance to the existing businesses and along this secondary road which will give access. These spaces will need to be relocated to avoid conflict with the accesses and/or the road will need to be made 2.0m wider where spaces are proposed on this street. The applicants were revising their plans at the time of writing this report.

#### Conclusion

8.30. Assuming that the above concerns relating to highways and parking can be satisfactorily addressed the development would accord with the adopted Northamptonshire Parking Standards and the development plan and would not be detrimental to highway safety. If these matters cannot be adequately resolved it will be necessary to consider if the development is acceptable in highway safety terms and, if not, possibly recommend a refusal on these grounds.

### Open Space and LEAP

#### Policy Context

8.31. Policy SS2 of the LPP2 requires developments to incorporate suitable landscape treatment. The approved Design Code includes a Section on Green Infrastructure containing Landscape and Play Strategies.

#### Assessment

- 8.32. Phase 1 and part Phase 1B includes a number of areas of amenity public open space at its periphery (particularly to the eastern and northern boundaries) which will act as a non-vehicular movement corridor connecting Norwood Farm to the existing residential areas of New Duston and St Crispin's and to the proposed Northampton West SUE to the north-west. These areas will also provide an attenuation pond and create new habitats for wildlife. Some changes will need to be made to the soft landscaping to remove non-native species in the interests of enhancing biodiversity. Phase 1B also incorporates a LEAP park at its centre.
- 8.33. The majority of the amenity open space will be planted with meadow grass and native species trees. Native species tree and shrub planting will primarily be used at the periphery of the site and more ornamental shrub and hedge plants will be used within the site and as front boundary enclosures for dwellings. Different plant mixes/trees will be utilised in front boundaries for different areas/streets which will help to make the development more legible and differentiate between the hierarchy of roads.

- 8.34. Low-level, soft landscaping is proposed to reduce the visual impact of frontage parking within the street scene. Planting beds should be provided between each group of no more than 4 adjoining bays as required by the Design Code although at the time of writing this report there were a number of examples which did not adhere to this. The applicants have been asked to amend their landscaping plans to address this.
- 8.35. The applicants have also been asked to provide some additional landscaping to soften the appearance of the bike/bin stores to serve Gateway Buildings 1 and 2. An additional planting bed and the use of climbing plants for the rear and side walls of these structures would reflect the aspirations of the Design Code.
- 8.36. Towards the centre of the site (and located in accordance with the Regulating Plan and Play Strategy in the Design Code) a Local Equipped Area of Play is to be constructed. Details of the play equipment are considered to be acceptable and accord with the requirements of the S106 agreement.
- 8.37. Footpath connections to link the site to Berrywood Road and St Crispin's are proposed but a reduction in the number of connections has been recommended by Officers to limit the number of new breaks to be made to the existing hedge along the eastern site boundary. This is in the interests of preserving as much of the existing wildlife corridor as possible. At the time of writing this report the applicants had been asked to amend their plans.

Conclusion

8.38. The landscaping proposals are largely consistent with the Development Plan and the Norwood Farm Design Code. Subject to the aforementioned amendments requested by Officers the proposals would be considered acceptable.

## Surface Water and Foul Drainage

Policy Context

8.39. LPP1 policy BN7 requires appropriate flood risk assessment to be completed and for development not to result in an increased risk of flooding to existing or proposed properties. Policy BN7A of the LPP1 requires new developments to have adequate and water supply and wastewater infrastructure. Policy SS2 of the LPP2 requires development to be adequately serviced with infrastructure and to consider flood risk.

Assessment

- 8.40. A site specific flood risk assessment (FRA) was submitted and approved as part of the hybrid permission. The Lead Local Flood Authority (LLFA) have offered no comments on this application at the time of writing this report but there are a number of conditions attached to the hybrid permission (such as the submission and approval of the surface water drainage scheme prior to commencement) which will need to be agreed with the LLFA under condition discharge applications. Therefore, it is considered that these matters are adequately controlled by existing conditions.
- 8.41. The principles of the waste/foul drainage were approved as detailed in the FRA with the hybrid permission and there are conditions attached to the hybrid permission which cover this matter.

Conclusion

8.42. The surface water and foul drainage details can be agreed with the LLFA and Anglian Water as separate condition discharge applications relating back to the hybrid planning permission and therefore the development would accord with the development plan policies.

#### Residential Amenity

8.43. Policy SS2 of the LPP2 requires new developments to have good standards of amenity for future occupiers and existing occupiers of neighbouring properties.

#### Assessment

- 8.44. Phase 1 and part Phase 1B does not directly adjoin any existing dwellings situated in the neighbouring residential areas of St Crispin's or New Duston. There is one residence off Sandy Lane (No. 139 which is also the Sandy Lane Nurseries business) which will share boundaries with the development. This house is a 1 ½ storey bungalow with rooms in the roof and a very shallow rear garden (most of the garden is to either side of the house). Plots 137 and 138 are currently proposed to be located only circa 13.5m to 16.5m from the rear elevation of 139 Sandy Lane and this does not comply with the minimum separation distance standard of 18.0m set out in our Design Guide. The applicants have been asked to increase the separation distance between the back of the existing dwelling and the proposed plots to at least 18.0m.
- 8.45. The separation distances between the proposed dwellings comply with the standards set out in the Design Guide. Whilst there are a few examples of proposed dwellings with a rear garden of less than 9.0m long most of these are corner plots and they are typically wider than many other gardens. Despite there being several examples of under-sized gardens Officers are satisfied that, on balance, that the proposed development would provide adequate amenity standards for future occupiers.

#### Conclusion

8.46. Phase 1 and part Phase 1B accords with the approved planning permission and Norwood Farm Design Code. If the development is amended as set out in paragraph 8.44 Officers consider that it would not result in any serious loss of residential amenity for existing residents and that an acceptable living environment would be created for future occupiers.

#### 9. FINANCIAL CONSIDERATIONS

9.1. CIL is payable on this development of circa £2,128,093 before any relief is granted.

#### 10. PLANNING BALANCE AND CONCLUSION

10.1. The principle of this development has already been established by the hybrid permission and the planning balance in that case obviously came down in favour of granting permission. The proposed development would deliver 349 new homes, including 52 affordable dwellings, on a site allocated in the LPP1 for this purpose. This must be afforded significant weight. Considerable weight should also be given to this scheme on the basis that it would provide some key green infrastructure in the form of public amenity space and an equipped children's play park. This development will contribute towards the implementation of the Sandy Lane Relief Road which is a critical piece of road infrastructure that will allow further residential developments (e.g. Northampton West SUE) to be delivered as set out in the LPP1.

10.2. The details of this residential phase accord with the extant hybrid planning permission and the parameters agreed in the approved Norwood Farm Design Guide and are largely in compliance with the Development Plan. The applicants still need to provide amended plans to address some detailed design, amenity, parking and ecology issues but assuming these can all be addressed to the satisfaction of Officers it is considered that there would be no sustainable reasons for refusing this application and the benefits of the scheme justify granting permission.

#### 11. RECOMMENDATION / CONDITIONS AND REASONS

DELEGATE TO THE ASSISTANT DIRECTOR FOR GROWTH, CLIMATE AND REGENERATION TO GRANT PERMISSION SUBJECT TO:

- 1. CONDITIONS (AND ANY AMENDMENTS TO THOSE CONDITIONS AS DEEMED NECESSARY); AND
- 2. RECEIPT OF SATISFACTORY AMENDMENTS REGARDING THE DESIGN, LAYOUT AND LANDSCAPING;

IF THE DESIGN, LAYOUT AND LANDSCAPING ARE NOT SATISFACTORILY RESOLVED BY 21 JULY 2022 AND NO EXTENSION OF TIME HAS BEEN AGREED BETWEEN THE PARTIES IT IS FURTHER RECOMMENDED THAT THE ASSISTANT DIRECTOR FOR GROWTH, CLIMATE AND REGENERATION IS GIVEN DELEGATED AUTHORITY TO REFUSE THE APPLICATION ON THE FOLLOWING GROUNDS (FINAL WORDING DELEGATED TO ASSISTANT DIRECTOR FOR GROWTH, CLIMATE AND REGENERATION):

- Unacceptable design in conflict with the approved Norwood Farm Design Code and/or the South Northants Design Guide and/or
- Loss of privacy for existing residential occupiers and unacceptable levels of privacy for future occupiers and/or;
- Harm to highway safety and/or;
- Harm to wildlife/biodiversity

#### **CONDITIONS**

TIME LIMITS AND GENERAL IMPLEMENTATION CONDITIONS

## **Compliance with Approved Plans**

1. The development shall not be carried out otherwise than in complete accordance with the approved plans and details unless a non-material or minor material amendment is approved by the Local Planning Authority under the Town and Country Planning (Development Management Procedure) (England) Order 2015 (as amended). The approved plans and details are:

#### **Plans**

Site Location Plan Drawing Ref: 22867 204 dated January 2022; Detailed Planning Layout Drawing Ref: NOR/DPL/01 Rev B received 18 May 2022; Affordable Housing Plan Drawing ref: NOR/AHP/001 Rev dated May 2022; Adoptable Road Plan Drawing Ref: 22867 201 Rev B dated 01 February 2022; Parking Plan Drawing Ref: NW/PAP/01 received 18 May 2022; Cycle Storage Plan Drawing Ref: NW/CSP/001 Rev B dated May 2022; Swept Path Analysis Drawing Ref: 22867 309 Rev C dated 20 June 2022; SLRR Dual Carriageway Plan Drawing Ref: NOR-SLRR/DCP Rev A dated May 2022;

Materials Layout Drawing Ref: NW/MAT/01 Rev B dated May 2022; Boundary Treatments Plan Drawing Ref: NW/MAT/001 Rev B dated May 2022; Refuse Plan Drawing Ref: NW/RP/001 Rev B dated May 2022;

## **House Types Plans and Elevations**

Berrywood Park House Types Pack received 07 June 2022; SLRR Frontage House Types Pack received 18 May 2022; Urban Core Edge House Types Pack received 07 June 2022; Urban Core House Types Pack received 18 May 2022; Garages and Bin Stores Pack received 07 June 2022; Street Scenes Drawing Rev A dated May 2022;

## **Landscaping Plans**

Public Open Space Proposals Drawing Ref: edp7448\_d001 Rev B Sheets 1 to 8 dated 10 June 2022;

On Plot Landscape Proposals Drawing Ref: edp7448\_d002 Rev B Sheets 1 to 12 dated 10 June 2022;

Play Space Design Drawing Ref: edp7448\_d003 Rev A dated 03 February 2022;

#### **Drainage Details**

Non-Technical Drainage Summary Report by JPP Consulting Ltd Ref: TL/NR/L-001-22867 dated 01 February 2022;

SuDS and Surface Water Drainage Strategy Drawing Ref: 22867 200 Rev B dated 01 February 2022;

Longitudinal Sections Drawing Ref: 22867 203 Rev A dated 27 January 2022.

Reason: To clarify the permission and for the avoidance of doubt.

CONDITIONS REQUIRING LOCAL PLANNING AUTHORITY WRITTEN APPROVAL OR TO BE COMPLIED WITH BY DEVELOPER BEFORE SPECIFIC CONSTRUCTION WORKS TAKE PLACE

## **Materials Samples**

2. Samples of the materials and finishes (including the timber cladding) to be used in the external walls and roofs of the dwellings and buildings shall be made available on site for inspection by the Local Planning Authority prior to the first use of those facing materials. The development shall thereafter be completed in accordance with the materials which have been approved in writing by the Local Planning Authority.

Reason: To ensure that the materials are appropriate to the appearance of the locality and to ensure the satisfactory appearance of the completed development in accordance with Policies SS2 of the South Northamptonshire Local Plan Policy and Government guidance contained within the National Planning Policy Framework

## **Natural Stone Sample Panel**

3. The external walls of the stone faced building(s) and dwelling(s) hereby approved shall be constructed in natural ironstone which shall be laid, dressed, coursed and pointed using a lime based mortar with brushed or rubbed joints in accordance with a sample panel (minimum 1 metre squared in size) which shall be constructed on site to be inspected and approved in writing by the Local Planning Authority before the stonework is commenced. The sample panel shall be constructed in a position that is protected and readily accessible for viewing in good natural daylight from a distance of 3 metres. The panel shall be retained on site for the duration of the construction contract.

Reason: To ensure that the materials are appropriate to the appearance of the locality and to ensure the satisfactory appearance of the completed development in accordance with Policies SS2 of the South Northamptonshire Local Plan Policy and Government guidance contained within the National Planning Policy Framework

#### **Colour Scheme for Doors**

4. Notwithstanding the approved Materials Layout Drawing Ref: NW/MAT/01 Rev B dated May 2022 all front doors and garage doors shall be finished in accordance with a colour scheme which shall have been previously submitted to and approved in writing by the Local Planning Authority.

Reason: In order to safeguard the visual amenities of the area in accordance with Policy SS2 of the South Northamptonshire Local Plan Part 2.

## **Details of Sub-Station/Gas Converter**

5. Plans and elevation drawings of the sub-station and gas converter building, including details of the facing materials and landscaping, to a scale of not less than 1:100 shall be submitted to and approved in writing by the Local Planning Authority prior to commencement of that work. The development shall be carried out in accordance with the approved details.

Reason: In order to safeguard the visual amenities of the area in accordance with Policy SS2 of the South Northamptonshire Local Plan Policy and Government guidance contained within the National Planning Policy Framework.

CONDITIONS REQUIRING LOCAL PLANNING AUTHORITY WRITTEN APPROVAL OR TO BE COMPLIED WITH BY DEVELOPER BEFORE OCCUPATION

## **Access and Parking**

6. The proposed access, parking and turning facilities shall be provided in accordance with the approved plans before first occupation of the dwellings hereby permitted. The access, parking and turning facilities shall thereafter be retained for use in connection with the development for those purposes only.

Reason: In the interests of highway safety, to ensure the provision of adequate off-street car parking and turning to comply with Policy SS2 of the South Northamptonshire Local Plan and Government guidance in Section 12 of the National Planning Policy Framework.

## **Boundary Enclosures**

7. The approved boundary enclosures (including acoustic walls/fencing), in respect of those dwellings which are intended to be enclosed/screened, shall be erected prior to the first occupation of those dwellings.

Reason: To ensure the satisfactory appearance of the completed development and to safeguard the privacy and amenities of the occupants of the existing and proposed dwellings in accordance with Policy SS2 of the South Northamptonshire Local Plan and Government guidance contained within the National Planning Policy Framework.

CONDITIONS TO BE COMPLIED WITH AT ALL TIMES

#### **Meter Boxes**

8. Any electricity or gas supply meter housings to be located on the external elevations of the buildings hereby approved shall be sited on the side or rear elevations of the buildings and shall be coloured to match the facing material against which it will be sited unless otherwise approved in writing by the Local Planning Authority.

Reason: In order to safeguard the visual amenities of the area in accordance with Policy SS2 of the South Northamptonshire Local Plan.

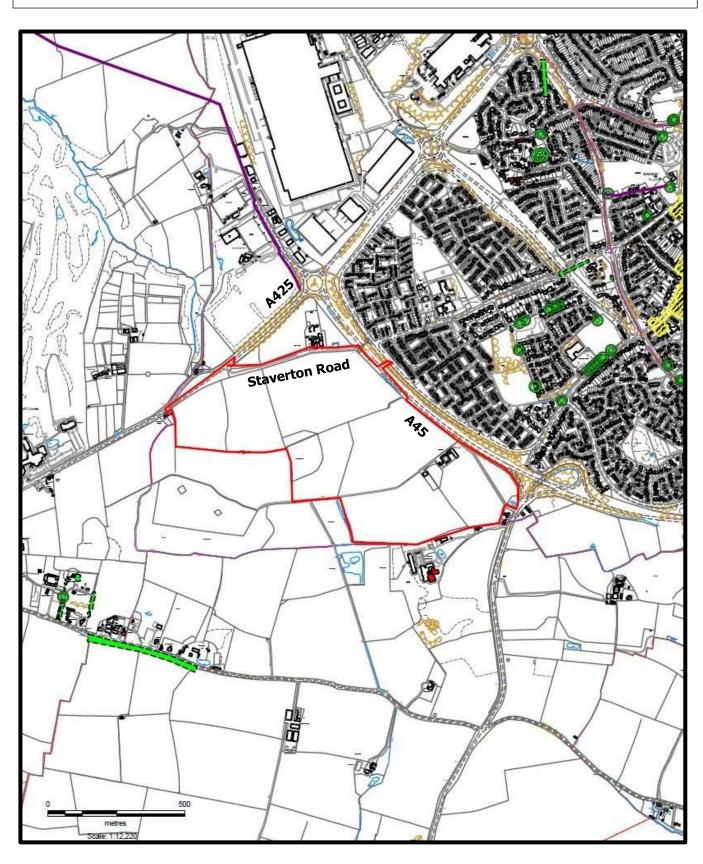
## **PD Rights Removed for Means of Enclosure to Fronts**

9. Notwithstanding the provisions of Class A of Part 2, Schedule 2 of the Town and Country Planning (General Permitted Development) (England) Order 2015 (or any order revoking or re-enacting or amending that order) no gate, fence, wall or other means of enclosure shall be erected, constructed or placed in front of the front wall of any dwelling and the highway or the flank wall of a dwelling at the junction of two roads, at any time, without the prior express planning permission of the Local Planning Authority.

Reason: In order to retain the open character of the development and area in accordance with Policy SS2 of the South Northamptonshire Local Plan.



**Parish: Daventry West** 




Town/Village: Daventry

Site Area: 50.8ha

Grid Location: SP 261543 455807

Map Scale: 1:2,220





C/2019/0750/1 **Application Number:** 

Location: Land at Malabar Farm, Staverton Road, Daventry

Discharge of Condition 8 (Design Code) of Outline application Proposal:

> (all matters reserved except principal means of access to highways) for a mixed-use development including up to 1100 dwellings, a 2 form entry primary school, local centre (A1, A2,

A3, A4, A5 & D1/D2 including C2/C3 facilities, associated

landscaping and demolition works -

**Applicant:** Crest Nicholson and Spitfire Homes

Agent: **Nexus Planning** 

Case Officer: Rebecca Grant

Ward: Daventry West

Reason for Referral: Affects Sustainable Urban Extension

**Committee Date:** 11/07/2022

### **EXECUTIVE SUMMARY OF PROPOSALS AND RECOMMENDATION**

# RECOMMENDATION: AGREE TO DISCHARGE THE DESIGN CODE CONDITION

# **Proposal**

Application to discharge condition 8 of the outline planning permission for Daventry South West Sustainable Urban Extension (SUE) which seeks to agree the Design Code for the development.

#### Consultations

No consultees have raised **objections** to the application.

The following consultees have raised **no objections** to the application:

Daventry Town Council, Local Highway Authority, Developer Contributions, Environmental Protection, Crime Prevention Design Advisor, Conservation Officer and Landscape Officer.

No consultees are **in support** of the application.

#### Conclusion

The proposed Daventry South West Design Code is consistent with the outline planning permission and represents a logical progression from the associated Masterplan and Design and Access Statement. The applicants are working with officers to amend and revise the code to produce a set of guidelines which should enable developers to design appropriate, detailed, reserved matters planning applications for this SUE. Condition 8 of the planning permissions can be discharged subject to receiving amendments to address the outstanding issues...

Members are advised that the above is a summary of the proposals and key issues contained in the main report below which provides full details of all consultation responses, planning policies, the Officer's assessment and recommendations, and Members are advised that this summary should be read in conjunction with the detailed report.

## **MAIN REPORT**

### 1. APPLICATION SITE AND LOCALITY

- 1.1 The site comprises of approximately 50 hectares of predominately agricultural land and is located on the south western edge of the Daventry urban area.
- 1.2 The site is enclosed along the northern eastern boundary by the A45 beyond which is the existing residential area and to the north by Staverton Road which is closed to through traffic following the construction of the A45. The A361 runs along parts of the south east boundary with agricultural fields and the Badby Park care home located beyond. Badby House (Our Lady of Passion Monastery) is a Grade II listed building. The farm complex of Malabar Farm lies adjacent to the A45 and is accessed from the A361.
- 1.3 The topography of the site has steep gradients falling in a northern and easterly direction. The agricultural fields comprise large parcels which are separated by hedgerows.
- 1.4 To the north west of the site is the remainder of the emerging HO1 allocation under separate land ownership (planning application reference DA/19/1000). Beyond the wider allocation, on the opposite side of the A425 is Staverton Sports Park. Daventry town centre is located approximately 2/3km to the north of the site and is linked via the existing footbridge over the A45. To the south is Staverton Wood and Oak Spinney with green fields being to the west. Long Buckby railway station lies approximately 8km (as the crow flies) from the site and provides services to London Euston and Birmingham New Street. Within 2km of the site are a range of shops and services.
- 1.5 The site comprises a significant proportion of Policy H08 allocation for the Daventry South West Sustainable Urban Extension (SUE) contained in Countryside and Local Plan (Part 2).

# 2. CONSTRAINTS

- 2.1. There are no designated archaeological heritage assets (scheduled monuments) within the site or within a 1km radius. There are three scheduled monuments within a 3km radius, these comprise of Borough Hill, Burnt Walls earthworks and Remains of a moated monastic retreat house, manorial courthouse and Inn at Badby.
- 2.2. There are three statutory designated sites within 2km of the site. These are Badby Wood Site of Special Scientific Interest (SSSI), Daventry Country Park Local Nature Reserve (LNR) and Daventry Reservoir and Country Park LNR. All three are at approximately 1.95km distance from the proposed site.
- 2.3. There are twelve Local Wildlife Sites (LWS) within 2km of the site. One is located within the site, and a further three are located directly adjacent to the site boundary. These are designated at the County level of importance.

2.4. A further fifteen potential wildlife sites (pLWS) are present within 2km of the site. These are sites 'either known or thought to be higher biodiversity level than the average countryside but have yet to be confirmed to be of LWS standard'.

#### 3. DESCRIPTION OF PROPOSED DEVELOPMENT

- 3.1. In November 2021 outline planning permission was granted for up to 1,100 dwellings, a primary school, a mixed-use Local Centre (Uses A1-A5, D1 and D2), together with associated public open space, landscaping, highways, sustainable drainage systems, and all ancillary infrastructure works. The current application seeks to discharge condition 8 of this permission which requires the submission and approval of a Design Code before any development commences. The applicant has submitted a site-wide Design Code which will cover all future phases of the permission.
- 3.2. The condition requires that the Design Code should be broadly in accordance with the submitted Design and Access Statement and should include, where relevant, details and guidance in respect of the following matters:
  - (a) Residential Areas: Including information on character areas, densities, block types, building types, clustering of affordable housing, the palette of materials, architectural details, building heights, building lines and boundary treatments;
  - (b) Local Centre: Including Information on design, form, character, scale, public realm and palette of materials;
  - (c) Streets: including information on the hierarchy, nature and form of streets, cycleways and footways; cross sections; character; materials, permeability and street landscaping where possible;
  - (d) Non-Vehicular Movement: Including information on the framework and hierarchy for pedestrians, cyclists and horse riders, rights of way, desire lines, and connectivity, materials, landscaping and surveillance;
  - (f) Parking: Information on car, lorry and cycle parking standards for residential, employment, commercial, leisure and schools;
  - (g) Landscape: including information on landscaped areas and green infrastructure including: amenity spaces; public open space; parks and play areas, street furniture; conservation of flora and fauna; and biodiversity mitigation measures;
  - (h) Drainage: details of surface and foul water drainage;
  - (i) Crime Prevention: Information on all residential, commercial, employment, leisure and public areas;
  - (j) Fire Hydrants: A scheme for the location of (on average) one fire hydrant for every 50 dwellings;
  - (k) Electricity Sub Stations: A scheme for the location of electricity sub stations where necessary.

The condition states that the development should be carried out in accordance with the principles of the approved Design Code. Therefore, it is anticipated that all future applications for phases within this development should follow the guidance and rules set out in the approved Design Code.

# 4. RELEVANT PLANNING HISTORY

4.1. The following planning history is considered relevant to the current proposal:

Application Ref.	Proposal	Decision
DA/2019/0750	Outline application (all matters reserved except principal means of access to highways) for a mixed-use development including up to 1100 dwellings, a 2 form entry primary school, local centre (A1, A2, A3, A4, A5 & D1/D2 including C2/C3 facilities, associated landscaping and demolition works.	APPROVED
DA/2019/1000	Construction of 140 dwellings and associated infrastructure including vehicular access from the A425, provision of public open space and green infrastructure including leap, demolition of Drayton Lodge and associated outbuildings and provision of drainage infrastructure (Bellway site)	APPROVED

## 5. RELEVANT PLANNING POLICY AND GUIDANCE

# **Statutory Duty**

5.1. Planning law requires that applications for planning permission must be determined in accordance with the development plan unless material considerations indicate otherwise.

# **Development Plan**

5.2. The Development Plan comprises the West Northamptonshire Joint Core Strategy Local Plan (Part 1) which was formally adopted by the Joint Strategic Planning Committee on 15<sup>th</sup> December 2014 and which provides the strategic planning policy framework for the District to 2029, the adopted South Northants and Daventry Local Plans (Part 2) and adopted Neighbourhood Plans. The relevant planning policies of the statutory Development Plan are set out below:

# West Northamptonshire Joint Core Strategy Local Plan (Part 1) (LPP1)

- 5.3. The relevant polices of the LPP1 are:
  - SA Presumption in Favour of Sustainable Development
  - S1 Distribution of Development
  - S3 Scale and Distribution of Development
  - S5 Sustainable Urban Extensions
  - S6 Monitoring and Review
  - S7 Provision of Jobs
  - S8 Distribution of Jobs
  - S9 Distribution of Retail Development
  - S10 Sustainable Development Principles
  - S11 Low Carbon and Renewable Energy

- C1 Changing Behaviour and Modal Shift
- C2 New Developments
- C3 Strategic Connections
- C5 Enhancing Local and Neighbourhood Connections
- RC2 Community Needs
- H1 Housing Density and Mix and Type of Dwellings
- H2 Affordable Housing
- H4 Sustainable Housing
- BN1 Green Infrastructure Connections
- BN2 Biodiversity
- BN3 Woodland Enhancement
- BN5 The Historic Environment and Landscape
- BN7a Water Supply, Quality and Wastewater Infrastructure
- BN7 Flood Risk
- BN8 The River Nene Strategic River Corridor
- BN9 Planning for Pollution Control
- BN10 Ground Instability
- INF1 Approach to Infrastructure Delivery
- INF2 Contributions to Infrastructure Requirements
- N4 Northampton West Sustainable Urban Extension

# Settlements and Countryside Local Plan (Part 2) for Daventry (LPP2)

- 5.4. The relevant policies of the Daventry LPP2 are:
  - H01 Daventry South West
  - HO8 Housing Mix and Type
  - ST1 Sustainable Transport Infrastructure
  - EN1 Landscape
  - ENV3 Green Wedge
  - ENV4 Green Infrastructure
  - ENV5 Biodiversity
  - ENV7 Historic Environment
  - ENV9 Renewable Energy and Low Carbon Development
  - ENV10 Design
  - ENV11 Local Flood Risk Management
  - CW1 Health and Wellbeing
  - CW2 Open Space Requirements

## **Material Considerations**

- 5.5. Below is a list of the relevant Material Planning Considerations
  - National Planning Policy Framework (NPPF)
  - Planning Practice Guidance (PPG)
  - The Planning (Listed Buildings and Conservation Areas) Act 1990
  - EU Habitats Directive
  - Natural Environment and Rural Communities Act 2006
  - Conservation of Habitats and Species Regulations 2017

- Circular 06/2005 (Biodiversity and Geological Conservation)
- Human Rights Act 1998 ("HRA")
- Equalities Act 2010 ("EA")
- Nortoft Study: Planning for the Future of Open Space, Sport and Recreation in West Northamptonshire

# 6. RESPONSE TO CONSULTATION

Below is a summary of the consultation responses received at the time of writing this report.

Consultee Name	Comment	
Daventry Town Council	<b>No objection</b> Due to the technical details submitted, they support the planning officer's advice.	
Local Highway Authority	Observations, no objection The principles of the pedestrian and cycle connections, public transport strategy, street typologies (including hierarchies), spine road types, secondary streets, shared surfaces, private drives, district centre and parking standards are all agreed	
Education Authority	Comments Raises questions in relation to the approved indicative layout and what is now proposed in relation to the supporting road network around the school and local centre.	
	The design of the school will be informed by the site in terms of layout and will be in accordance with Building Bulletin 103. The proposed Design Code would create a significant financial burden on its delivery, the cost of which would need to be borne by the development and not an additional cost to the Council.	
Daventry Environmental Protection	Comments  Recommends that the applicant applies to discharge any related noise conditions before it makes any decisions with regards to site layout.	
Crime Prevention Design Advisor	No objection  No objection to parking and layout. Note reference to the use of bollard lighting and comments that Northants Police do not approve the use of bollard lighting.	
Landscape Officer	Comments  Not wholly convinced by 4.2 Establishing a New Place in terms of the sectional growth of a settlement which can be conjecture and does not appear to tie into Section 4.3 Character Areas.  Numbering is confusing and does not correspond easily with the character area.  The strengthening of the boundary around Stepnell Park is noted. The strengthening of the boundary is important in terms of providing mitigation for views from A425.  The Tree Planting Strategy can only be used as a guide without understanding numbers, specific locations as well as the	
Conservation	associated shrub and hedge planting. Not convinced by the zone next to Badby House being planted with fruit, foraging and edible species given the need for advanced planting.  Comments	

Officer	Is there sufficient space at the southern edge of the site to increase the extent of housing and to accommodation a pedestrian cycle route whilst retaining an effective green buffer to Badby House?  Edge Character Area – no real description of the southern rural
	edge/Badby House context.

An updated Design Code was submitted and is out to consultation at the time of drafting the report. Members will be updated of consultee comments at the committee meeting.

#### 7. RESPONSE TO PUBLICITY

There is no statutory duty to consult on applications to discharge conditions. In accordance with the Council's protocol only targeted consultations were undertaken with consultees and no third parties or neighbours were consulted.

### 8. APPRAISAL

### What is a Design Code?

- 8.1. The MHCLG Planning Policy Guidance on 'Design: process and tools' describes design codes as "illustrated design requirements that provide specific, detailed parameters for the physical development of a site or area" (Paragraph: 008 Ref ID: 26-008-20191001).
- 8.2. A design code is a technical delivery document which should serve as a quality benchmark that can be applied to the whole development. Design Codes should be read in conjunction with other documents, which set out a clear vision, principles and character for the development, such as the Design & Access Statement and Masterplan. Codes should develop the design vision and provide a clear set of requirements (the codes) to achieve/deliver this vision. The Spatial Masterplan provides the broader place-based vision, whilst codes interpret and articulate this vision.
- 8.3. A design code should not constrain the detailed design solutions for individual phases but it should set out a general design approach and aspirations for the provision of a number of different character areas across a large development. The proposed design approach should be informed by a character analysis; an appraisal of existing development within the vicinity of the site. The code should include a sufficient variety of character areas in order to create distinct places within a large scheme to make the development visually interesting and legible. At the same time, it should also ensure consistency in the detailed design for buildings within each area to produce harmonious and attractive spaces and neighbourhoods.
- 8.4. A design code should also set out rules for how strategic infrastructure will be dealt with across the development. For example, illustrations showing the hierarchy of various road types should be included and give minimum/maximum widths and surface treatments for the various elements within the highway (carriageway, verge, footpath, cycleway etc.). Examples of other strategic matters which would typically be addressed are parking, non-vehicular movement, connectivity, public open space, play areas, the local centre, affordable housing, refuse, drainage, crime prevention, utilities, street furniture etcetera.
- 8.5. On a multi-phased development scheme (such as a SUE) where it is likely that a number of different developers will build out various parts of the site, a design code is an

important document in ensuring that the development and its strategic infrastructure is delivered in a coherent and harmonious way. It should provide developers with a 'guide book' for all future reserved matters applications for the various phases of the SUE which would be expected to adhere to the code.

# **Daventry South West Design Code**

8.6. Officers from Daventry have been working together with the agents and applicants, to agree a Design Code for Daventry South West. The applicants are in the process of addressing the concerns and matters raised by officers and consultees. Subject to addressing the issues raised, the code is considered to be acceptable. The following description and assessment of the various sections within the Daventry South West Design Code explain how officers have arrived at this view.

#### Character Area

- 8.7. The character assessment section was revised and expanded to ensure that it provided a thorough and accurate appraisal of existing character areas within Northampton and surrounding villages. A section has been included to provide a conclusion to the character assessment which states that features will be carried through into the development and cohesively add to the urban growth of Daventry Town.
- 8.8. The agents have been requested to include a table to summarise the Character Analysis to highlight those characteristic to be taken forward into the Design Code. This approach should ensure that development coming forward will be locally distinctive and respectful of its context.

# Overarching Design Instructions

- 8.9. Overarching Design Instructions will be presented via a Regulating Plan which will show where various features and character areas will be located within the development. At the time of drafting the report, the Regulating Plan has not been submitted although regular discussions are taking place with the agents. Members will be updated at the Committee meeting.
- 8.10. This Regulating Plan should be consistent with the higher-level Masterplan which was approved under the outline permission. This means that the siting of key strategic infrastructure such as the accesses, spine road, development parcels, the school and local centre, public open spaces, structural planting and sports pitches have been brought through from the Masterplan into the Regulating Plan. The RP provides more detail than the MP by also showing the locations of: secondary streets; future access points to the approved Bellway site to the north; pedestrian/cycle routes; Neighbourhood Equipped Area of Play (NEAP), Local Equipped Areas of Play (LEAP) and Local Areas of Play (LAPS); drainage attenuation ponds; keynote spaces; keynote dwellings; and character areas.

# Movement Strategy

8.11. This section sets out the locations of the primary and secondary roads and pedestrian and cycle routes. A set of Street Typologies provides a guide to illustrate how a hierarchy of streets will be implemented within the development going from spine roads as highest level street type, to loop roads, connecting streets and to mews/private drives at the bottom level. The typologies include diagrams to show typical sections through the different road types. Details of the road speeds, accessibility for buses, widths and construction of carriageways, footpath/cycleways and verges are provided. It also includes Parking, a Public Transport Strategy and links to surrounding developments.

- 8.12. The Parking guidance accords with the adopted Parking SPD for Northamptonshire and advocates a wide range of parking solutions that can be applied across the development including parking courts. Whilst Highways and the CPDA have reservations about the use of parking courts it has been agreed that these could be used infrequently where they are well overlooked and secure and where this would allow a better-quality street scene. Having a wide selection of parking options seeks to reduce the reliance on having perpendicular parking immediately in front of dwellings which can be detrimental to residential amenity and the street scene.
- 8.13. At the time of drafting the report comments from the LHA have not been received. Members will be updated at the Committee meeting. The Design Code has however been revised to take account of comments from the Local Highway Authority.

Site Wide Principles

- 8.14. The Site Wide Principles cover the following matters which have implications for the whole site: project phasing, drainage strategy, affordable housing, accessible/adaptable dwellings, crime prevention, utilities strategy, refuse strategy, fire hydrant strategy and noise.
- 8.15. The Layout Principles comply with the rules of good urban design by seeking to ensure a clear distinction between private and public spaces, good surveillance of the public realm and the provision of private spaces that are easier to protect from intrusion. Similarly, the principles set out in the code are also consistent with national and local policies on crime prevention by seeking to have outward facing development blocks with active frontages to all public and semi-public spaces; i.e. windows and doors facing onto to streets, parking courts, open spaces, footpaths and play areas to provide good surveillance.
- 8.16. The principles for affordable housing comply with the majority of local policies and standards. Smaller clusters (5 to 15) are proposed in accordance the former DDC's SPD on Affordable Housing.
- 8.17. The guidance relating to utilities is considered to be appropriate and will serve as a solid basis for the drawing up of detailed reserved matters. First iterations of the code did not provide suitable examples of soft landscaping and screening for electricity sub-stations but additional and more appropriate examples were added by the applicants in response to officer feedback.

Character Areas

- 8.18. This section of the code breaks the development down into character areas (and subcharacter) and makes specific recommendations for the architectural approach to be utilised within each of these areas. These instructions are based upon the findings of the character analysis and the different neighbourhoods and character areas primarily take their cues from the closest neighbouring developments where this has been justified in the analysis.
- 8.19. Four neighbourhoods are proposed:

Town (urban/mixed use) adjacent to entrance into the development of the A43.

Core (including the spine road) which links from the town character area and heads south and also west.

District (suburban) which forms a large area fronting the A43 and also the green link.

- Edge (green edge) forming the edges of the development facing the wider environment.
- 8.20. Ironstone, brick, render and timber cladding with slate effect tiles or smooth, plain tiles will be the most commonly used materials (as evidenced by the character analysis).
- 8.21. Town (urban/mix use). Located within the heart of the development, to the west of the roundabout off the A43. This includes the primary school, local centre and residential uses. Materials will be inspired by Daventry town centre, predominately red brick with a secondary contrast palette to include options such as render, cladding and ironstone. Flexibility is key to enable focal buildings to be planned at key frontages. At the upper levels there will be a mix of residential, commercial and community uses.
- 8.22. Core (including the spine road). The Core character area provides primary connectivity along the east to west spine road, as well as to the southern residential areas. It will be predominately residential in terms of uses and will provide legible connections to the local centre. The Core character area is straight and long in nature which emphasises the terminating views of the town character area and edge character area. Buildings will be higher and less variation will be seen in architectural features to create a consistent rhythm along the streets.
- 8.23. <u>District (suburban)</u>. This forms the residential core of the development. The character area generally comprises a semi-formal and ordered arrangement of development blocks and tertiary streets that are structured to provide views out to the edges and open space beyond. Predominant use of semi-detached or terraced units, located on smaller plots. Use of more suburban building forms, reflecting the existing surrounding development of Daventry centre will be delivered. It will provide an identifiable contrast to the Core, Edge and Town character areas.
- 8.24. Edge. This area will respond to the rural nature of the former agricultural fields and farmland. In particular the materials and boundary treatment will reflect the location of the edge of the development onto its rural surroundings. Development will reinforce the location of the green infrastructure and provide permeability to pedestrian and cyclist routes. Lower buildings and public open space will be provided to protect views over Stepnell Spinney and the surrounding external green open space.
- 8.25. Officers are satisfied that the Detailed Design Instructions will provide for enough variety and flexibility to create a visually interesting, distinctive and legible development whilst also giving enough detail to guide the design of reserved matters applications to ensure a consistency of approach which is respectful of the surrounding areas.

# Green Infrastructure

- 8.26. This section sets out details for the landscaping strategy to be applied across the SUE. The strategy gives guidance about the principles to be applied when designing the key green spaces for the development. The landscape within the development will provide a series of interconnected parks which are based around existing site features and located in places that help assimilate the housing into the wider surrounding environment.
- 8.27. The strategy will look into each key area within the landscape and set out principles that will be taken forward in future Reserved Matters application. This includes, Stepnell Park, local centre, green links, Badby edge, High Point Park, wetland edge and residential green.
- 8.28. A Planting Palette is included for the various types of green spaces as well as for each of the landscape areas. This describes the species of plants to be used within each

- area. Using plants of varying shapes, sizes and colours will help to create a distinctive character and reinforce and harmonise with the built form.
- 8.29. Also included in this chapter are sections to illustrate how land levels vary across the site in relation to the proposed open spaces/green link/parks.
- 8.30. Officers are satisfied that the landscaping strategy will help developers to design appropriate detailed landscaping proposals for the development which will be sympathetic to and support the creation of distinctive character areas.

### 9. FINANCIAL CONSIDERATIONS

9.1. CIL is payable at the relevant rate for residential and retail uses on commencement.

## 10. PLANNING BALANCE AND CONCLUSION

- 10.1. The proposed Daventry South West Design Code is consistent with the outline planning permission and represents a logical progression from the associated Masterplan and Design and Access Statement. The applicants have worked with officers to amend and revise the code to produce a set of guidelines which should enable developers to design appropriate, detailed, reserved matters planning applications for this SUE. Condition 8 of the planning permissions should be discharged.
- 10.2. A further amendment is required to the Design Code prior to Officers being in a position to recommend discharging the condition.

### 11. RECOMMENDATION

- 11.1. RECOMMENDATION TO DELEGATE TO THE HEAD OF DEVELOPMENT MANAGEMENT TO APPROVE THE DETAILS SUBMITTED PURSUANT TO CONDITION 8 (DESIGN CODE) SUBJECT TO THE FOLLOWING MATTERS BEING ADDRESSED IN A REVISED DESIGN CODE AND CONSIDERED ACCETPABLE:
  - The submission of a revised section of the code on summary and character analysis table.
  - The submission of a Regulating Plan.
  - Clarification of a number of issues raised by the case officer including chimneys, relationship with Badby House, use of edible landscaping, affordable housing, drainage and utilities design.
  - Comments being received and addressed by consultees.

